Attachments B1 – B12: Maps of RHID properties

B1:



Figure B1 - East of Rouse, South of Quincy, North of Centennial



Figure B2 - East 4th Street, North and South of the road, just east of Water Street, west of the High School

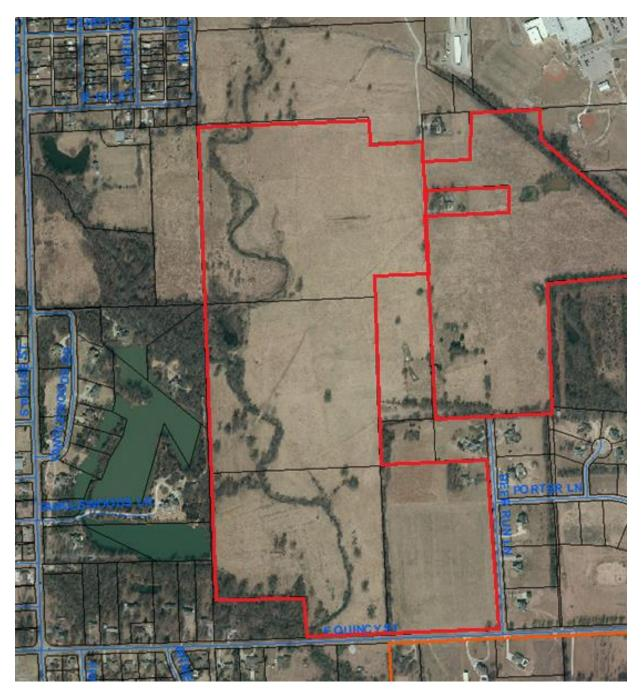


Figure B3 - East of Rouse, between 4th Street and Quincy

B4:

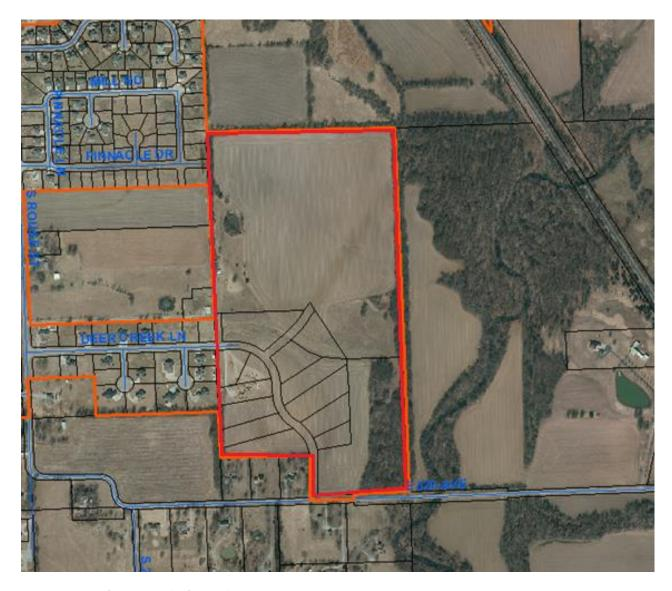


Figure B4 - East of Rouse, north of E. 520th

B5:



Figure B5 - East of Walnut, South of the Home Depot, East of US 69 Highway

B6:



Figure B6 - East of N. Rouse, between 20th street and 27th street

B7:



Figure 7 - West of Rouse, north of 21st Street

B8:



Figure B8 - North of Countryside Addition, South of Meadowlark Elementary

B9:



Figure B9 - North of Countryside, West of Free King, South of 14th

B10:



FigureB 10 - Between Michigan and Joplin, 25th and 30th

B11:



Figure B11 - South of Atkinson, North of 31st

B12:

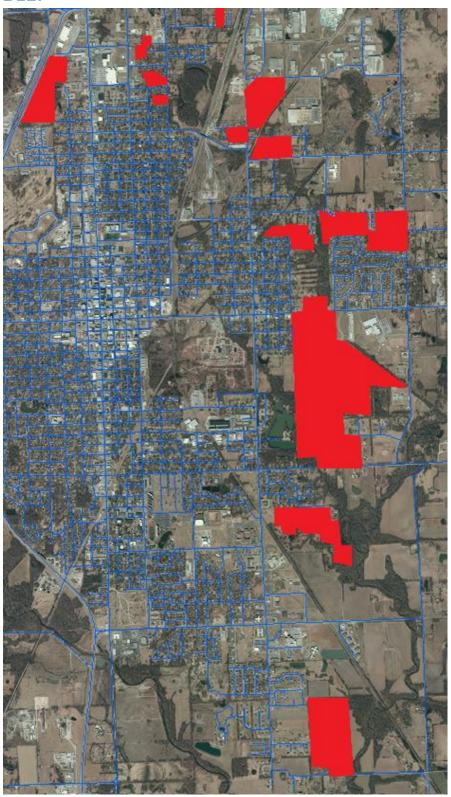


Figure B12 - Overview of all parcels in RHID